Open Space, Recreation, and Environmental Resources Plan 2020

East Marlborough Township

Public Meeting #2

August 18, 2020



BRANDYWINE Conservancy

and n 2020 ship

Project Overview

East Marlborough Township

Open Space, Recreation and Environmental Resources Plan

Timeline

Tasks	Month 1	Month 2	Month 3	Month 4	Month 5	Month 6	Month 7	Month 8	Month 9	Month 10	Month 11	Month 12	Month 13
14585	month	MOILUL 2	MORULS	month 4	MONULO	MOILING	month 7	MOTULIO	montal 9	Monurio	Monul II	month 12	Month 13
Project Tasks	8									1			
1 Project Management													
2 Existing Conditions Inventory and Data Collection							2	5	5			16	2
3 Vision, Goals, and Objectives													
4 Plan for Open Space													
5 Plan for Recreation Facilities													5
6 Plan for Multimodal and Greenway Connections													-
7 Plan for Existing Open Space		6											
8 Organization, Management and Financing	8											2	8
9 Implementation Strategies	8		1.E									2	8
Public Participation													
Plan Advisory Committee Meetings	PAC 1		PAC 2		PAC 3		PAC 4		PAC 5	PAC 6			PAC 7
Public Meetings	40			PM 1				2	S	Ph.			PM 3
Public Survey			s										
Key Person Interviews										22			
Open Space and Recreation Tour		9 <u>.</u>					TOUR					· · · · · · · · · · · · · · · · · · ·	
Deliverables													
Draft Report													
Final Report		15		-	-				_	-		_	
Formal Plan Adoption		0											-
Act 247 Review													



Plan Advisory Committee

- John Daly
- Ann Einstein
- Josh Farkas
- Abbie Kessler
- Robert McKinstry
- Paul Redman
- John Rosencrans
- John Sanville
- Cuyler Walker
- Karen White





Public Meeting #1 Recap

- November 6, 2019
- Inventory Maps
- Activities
 - Key Destinations and Connections
 - Top 5 Natural and Cultural Priorities
 - Top 5 Parks and Recreation Priorities
 - Top 5 Priorities for 26-Acre Parcel (New Park)





Community Survey Highlights

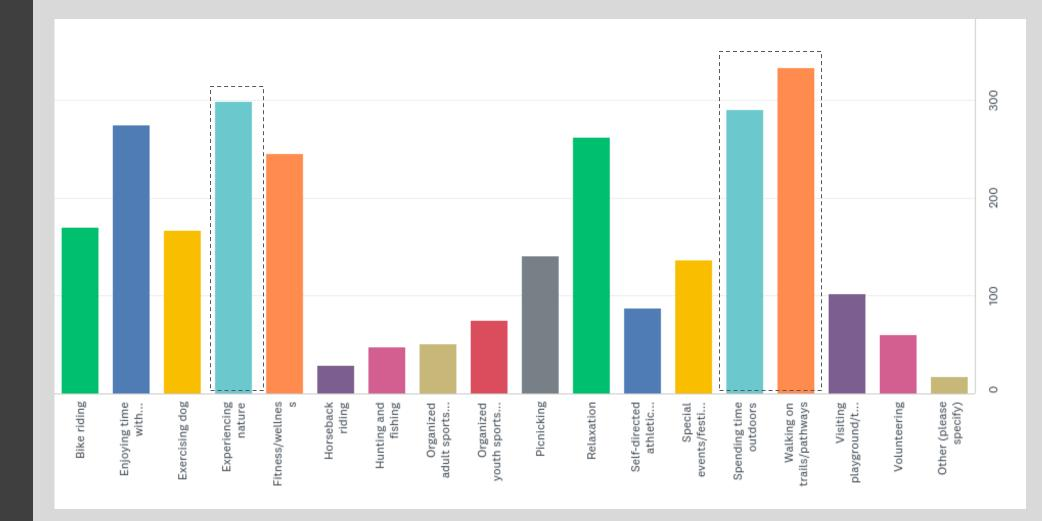
<u>Top 3</u>

- Walking on
 trails/pathways
- Experiencing nature
- Spending time outdoors

Bottom 3

- Horseback riding
- Hunting and fishing
- Organized adult sport
 activities


Q7: What experiences are you looking for when visiting parks and recreation areas? (Please check all that apply.)





Draft Plan Chapters

- 1 Introduction
- 2 Evaluation
- 3 Open Space Preservation
- 4 Bicycle and Pedestrian Facilities
- 5 Parks and Recreation Facilities
- 6 Action Plan



Open Space, Recreation, and Environmental Resources Plan 2020






BRANDYWINE

CONSERVANCY

Draft Plan Chapters

- 1 Introduction
- 2 Evaluation
- 3 Open Space Preservation
- 4 Bicycle and Pedestrian Facilities
- 5 Parks and Recreation Facilities
- 6 Action Plan •





Chapter 3 Open Space Preservation

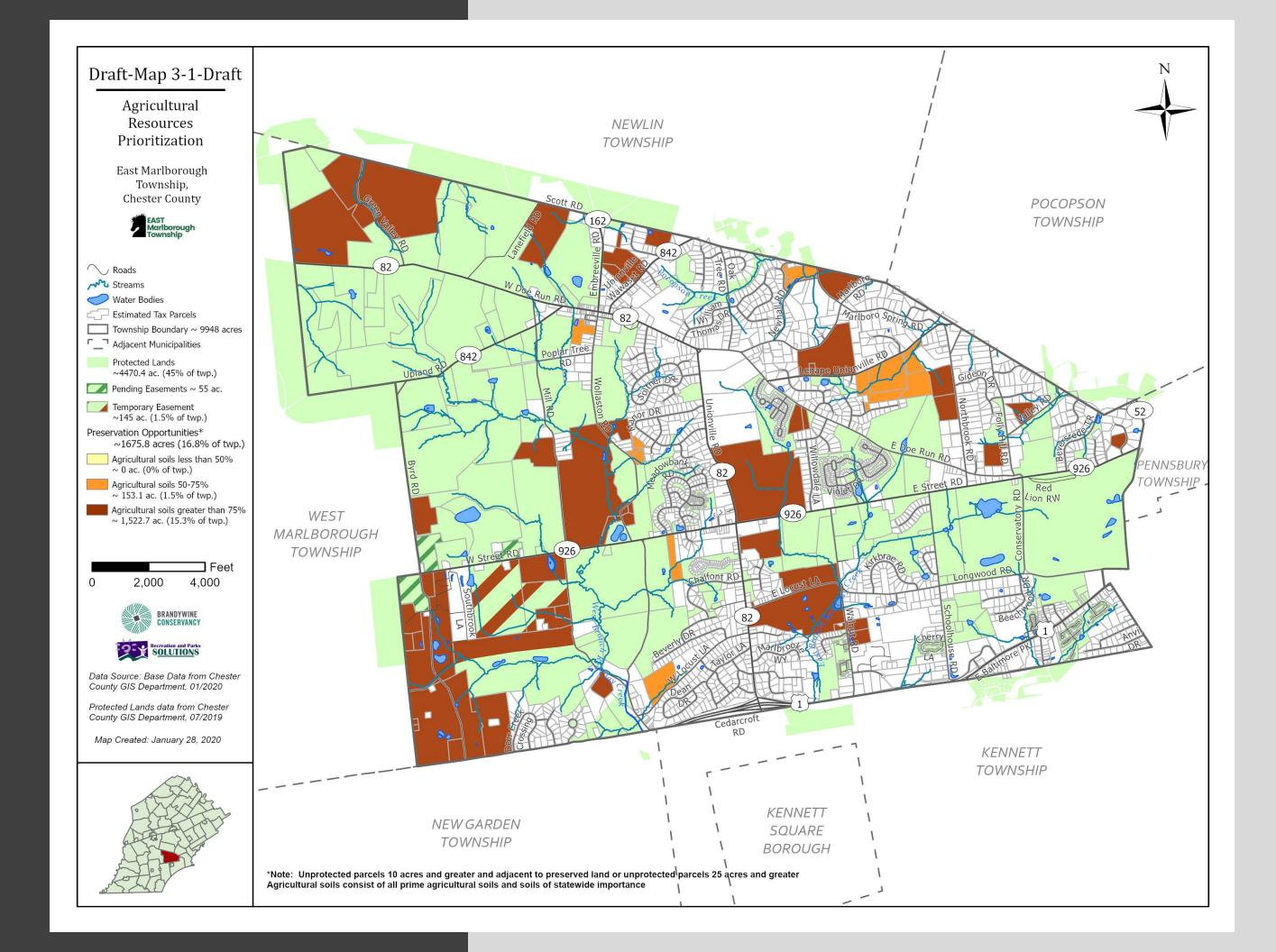
- Open space prioritization review
 - Agricultural
 - Natural Resources
 - Historic and Cultural
 - Combined (2)
- Recommendations
 - Continue to acquire interests in open space
 - Promote action to enhance natural resource protection
 - Promote action to enhance cultural resource protection
 - Support land use and management for resource protection
 - Refine regulatory tools
 - Promote community education

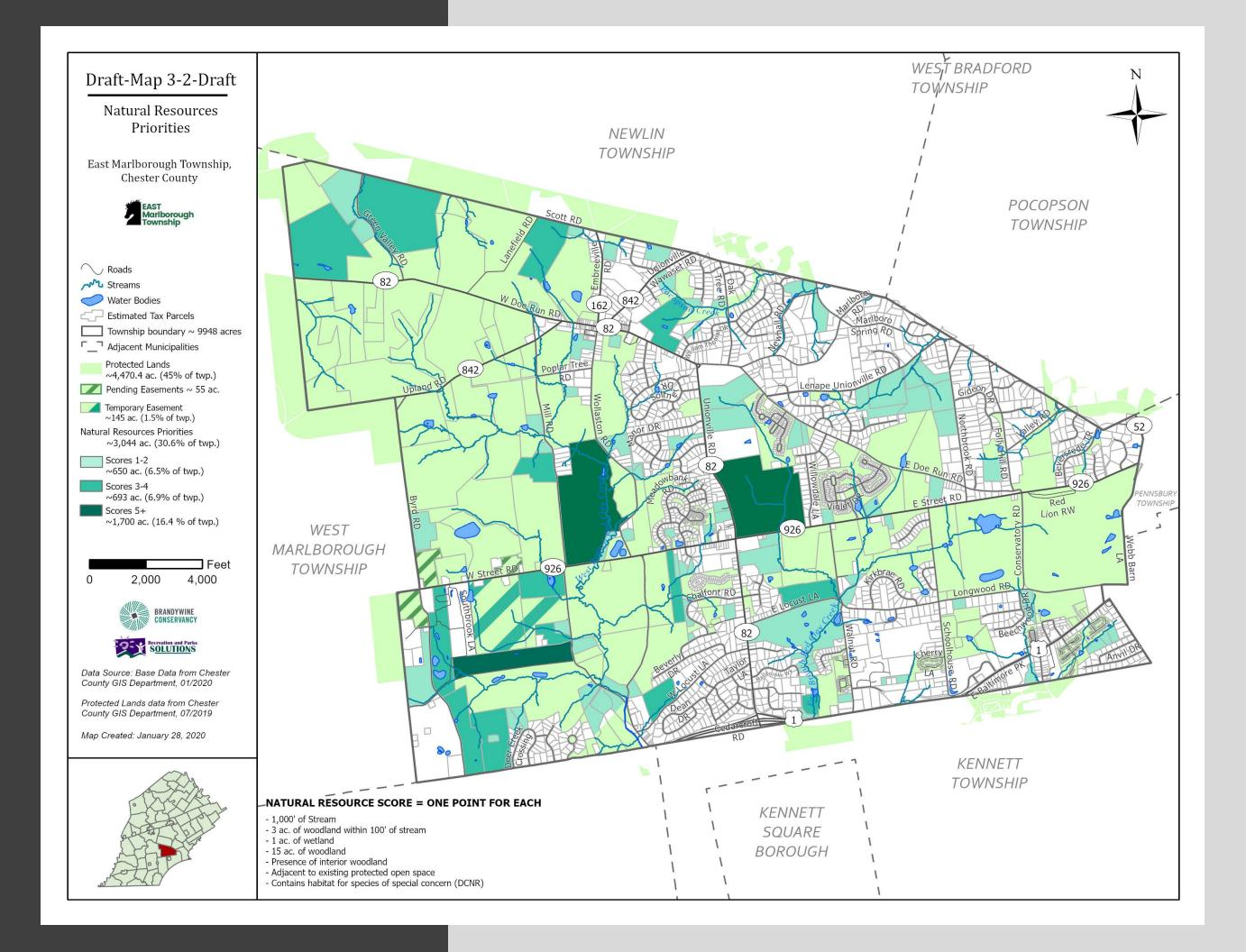


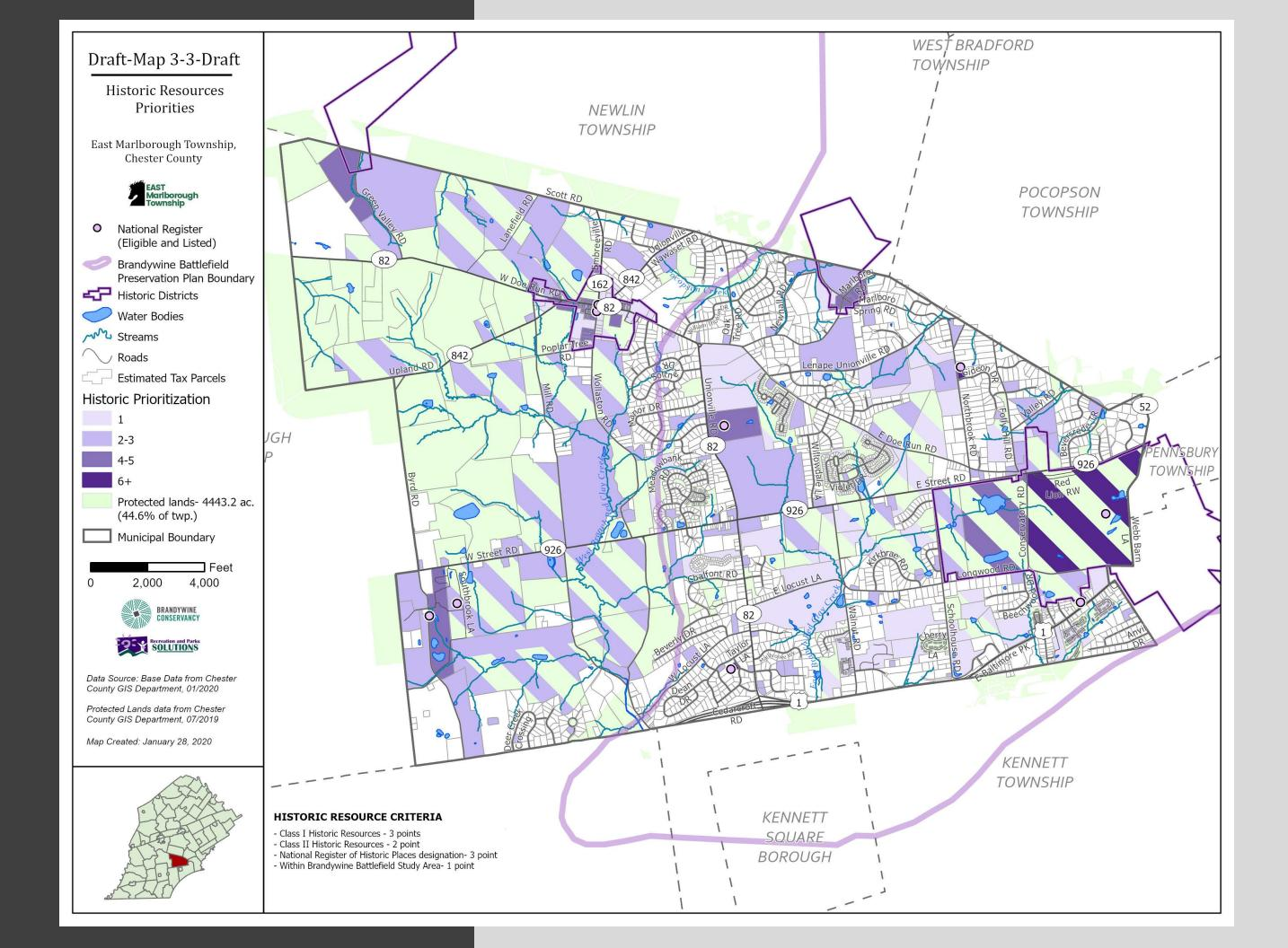


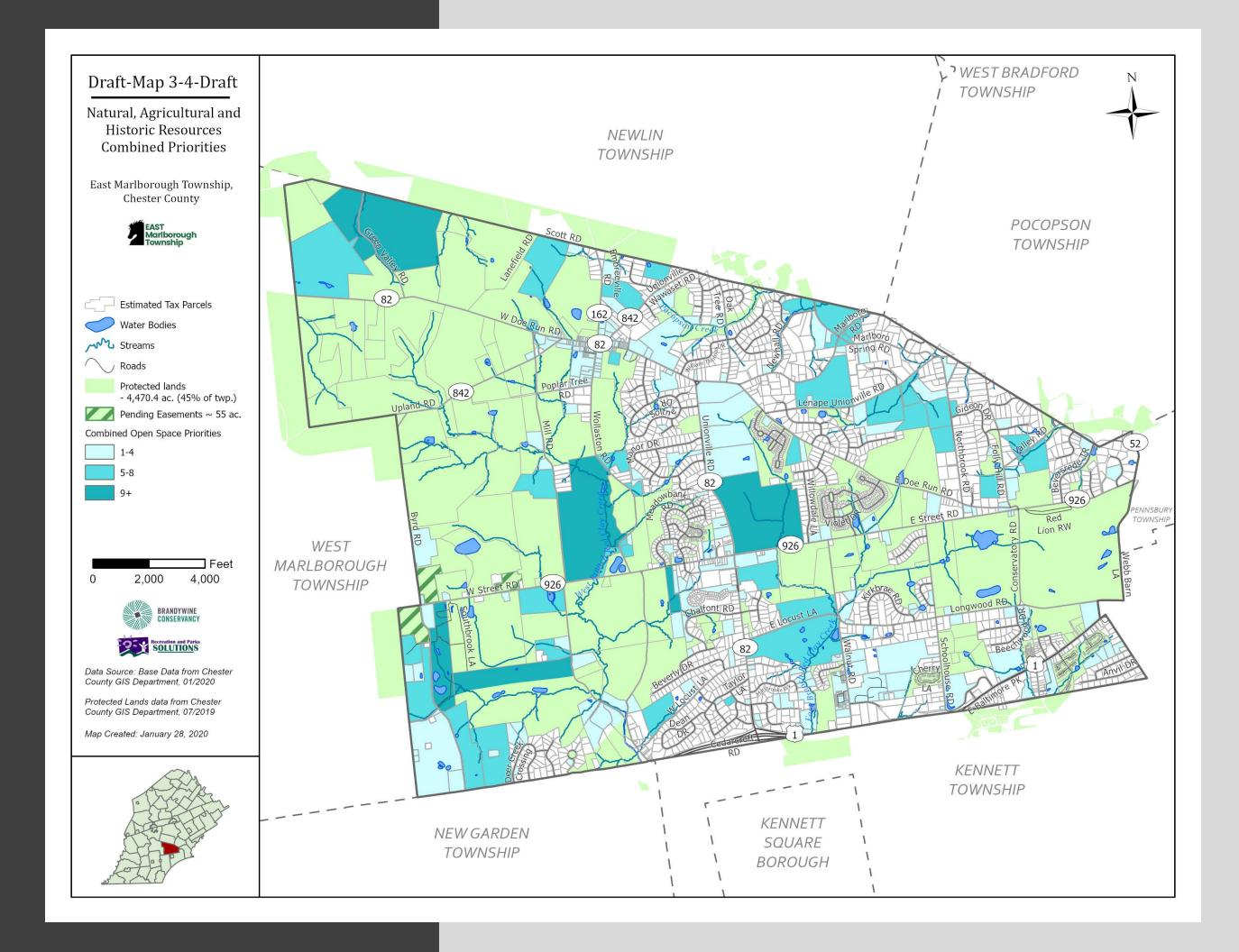


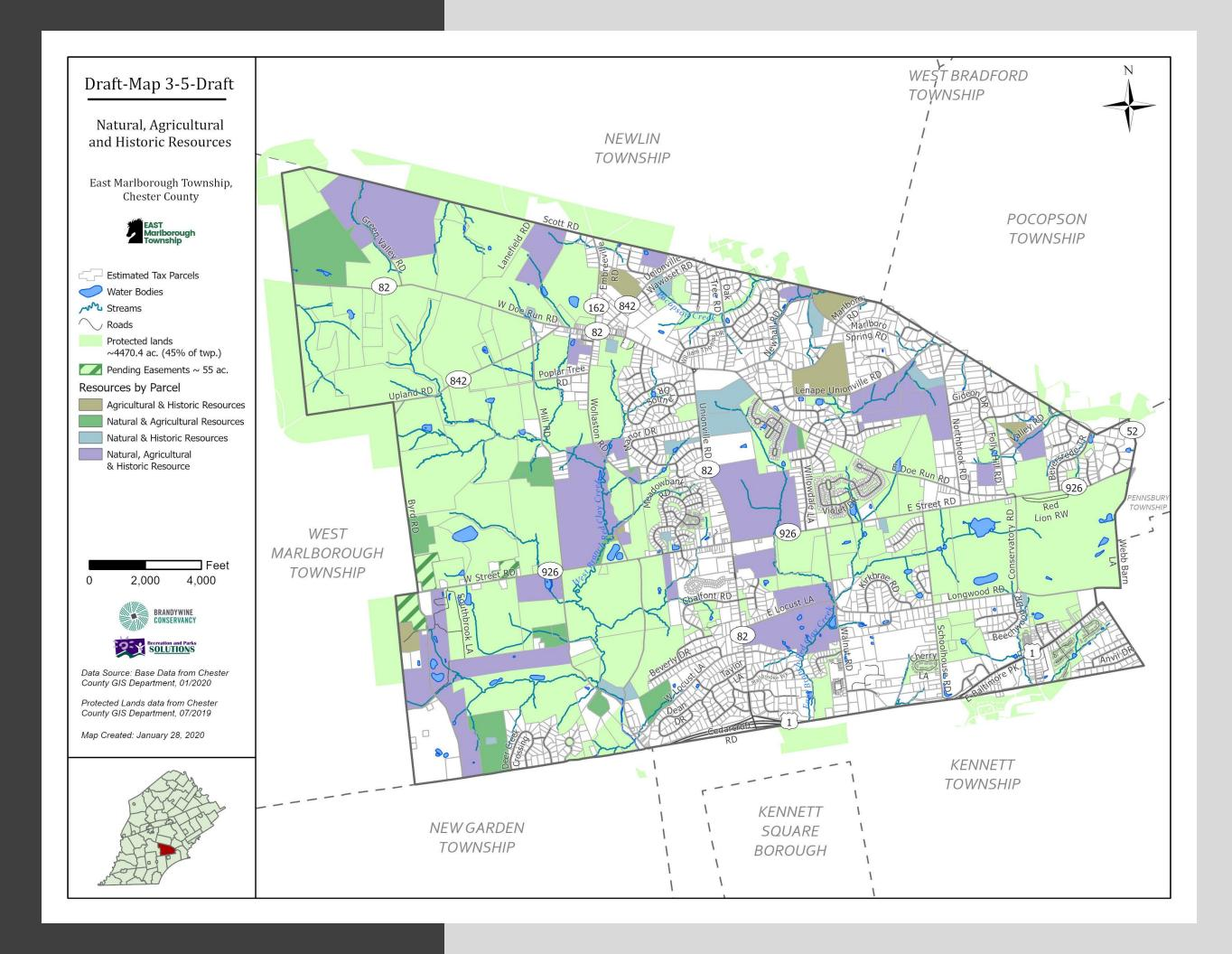










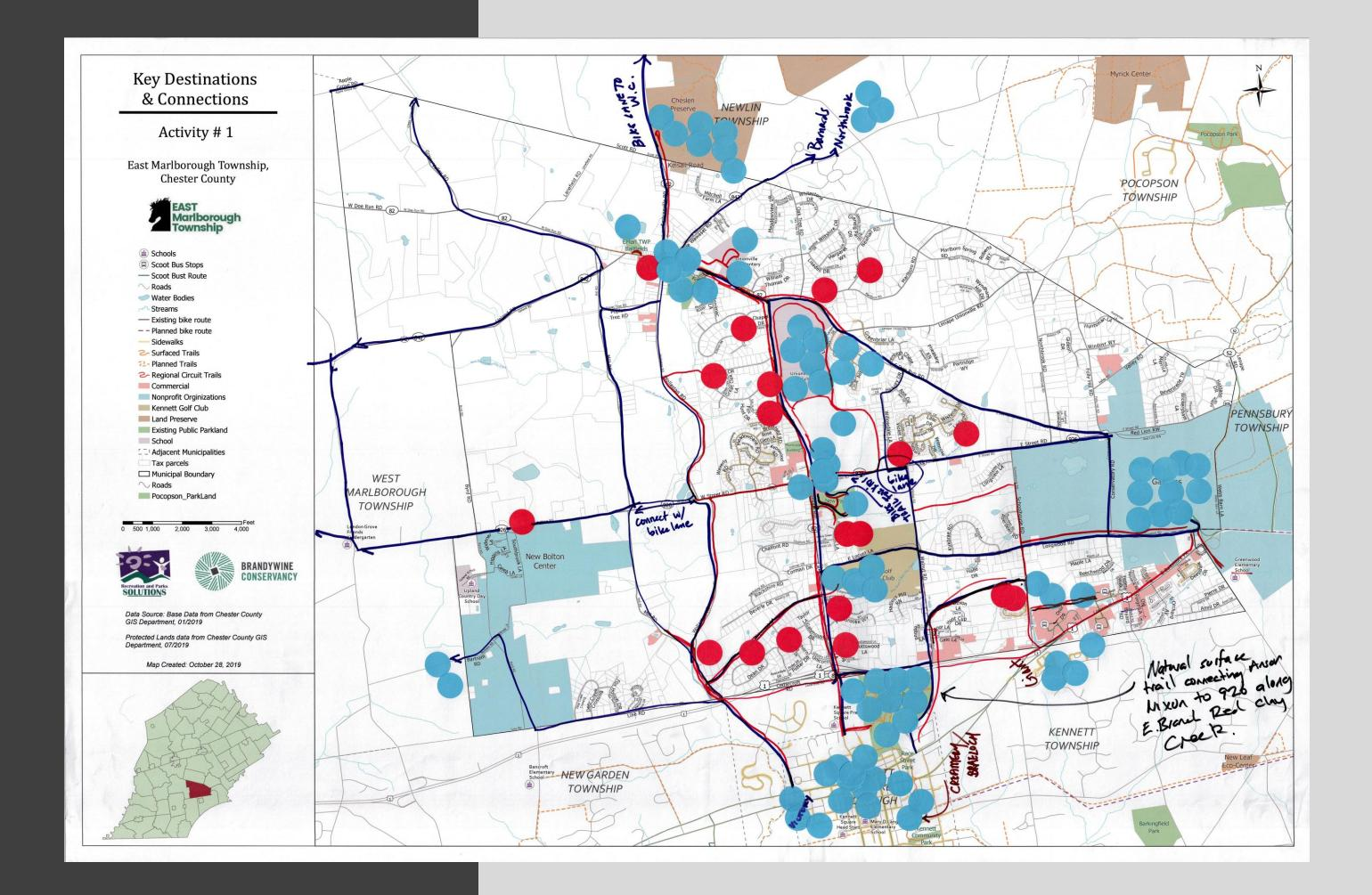


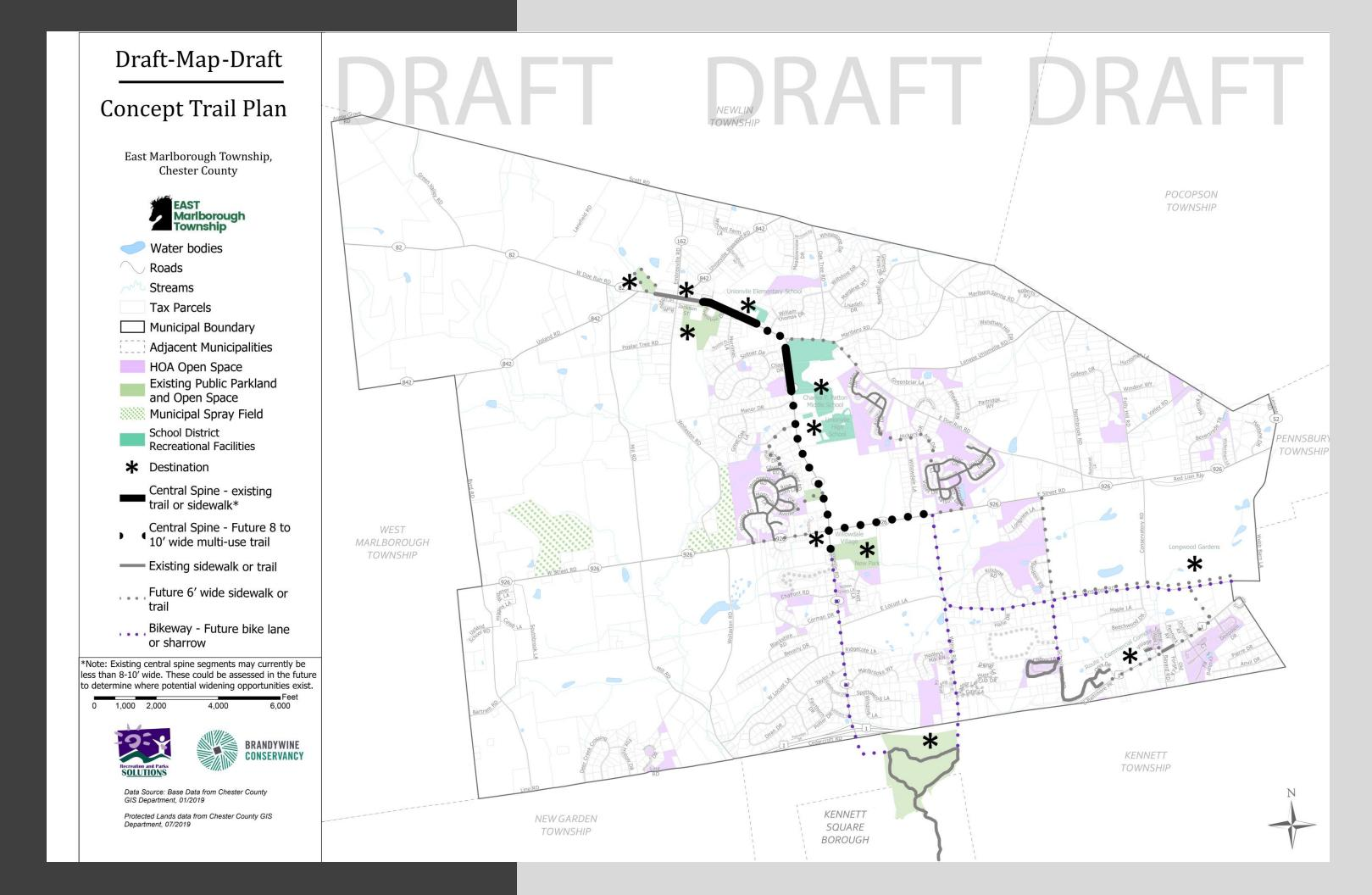
Chapter 4 Bicycle and Pedestrian Facilities

- Analysis of needs
- Feasibility
 - Destinations
 - Future opportunities
- Potential benefits
- Conceptual routes
 - Off-road
 - On-road
- Recommendations
- Projected costs









Chapter 5 Parks and Recreation Facilities

- Community profile
 - NRPA standards
- Funding
- Recreation programming
- Recommendations
 - Existing parks
 - Future parks
 - Park maintenance
 - Marketing and public awareness
 - Collaboration and partnership
 - Financing
- New Park Conceptual Sketch



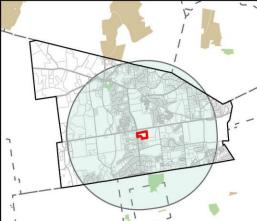


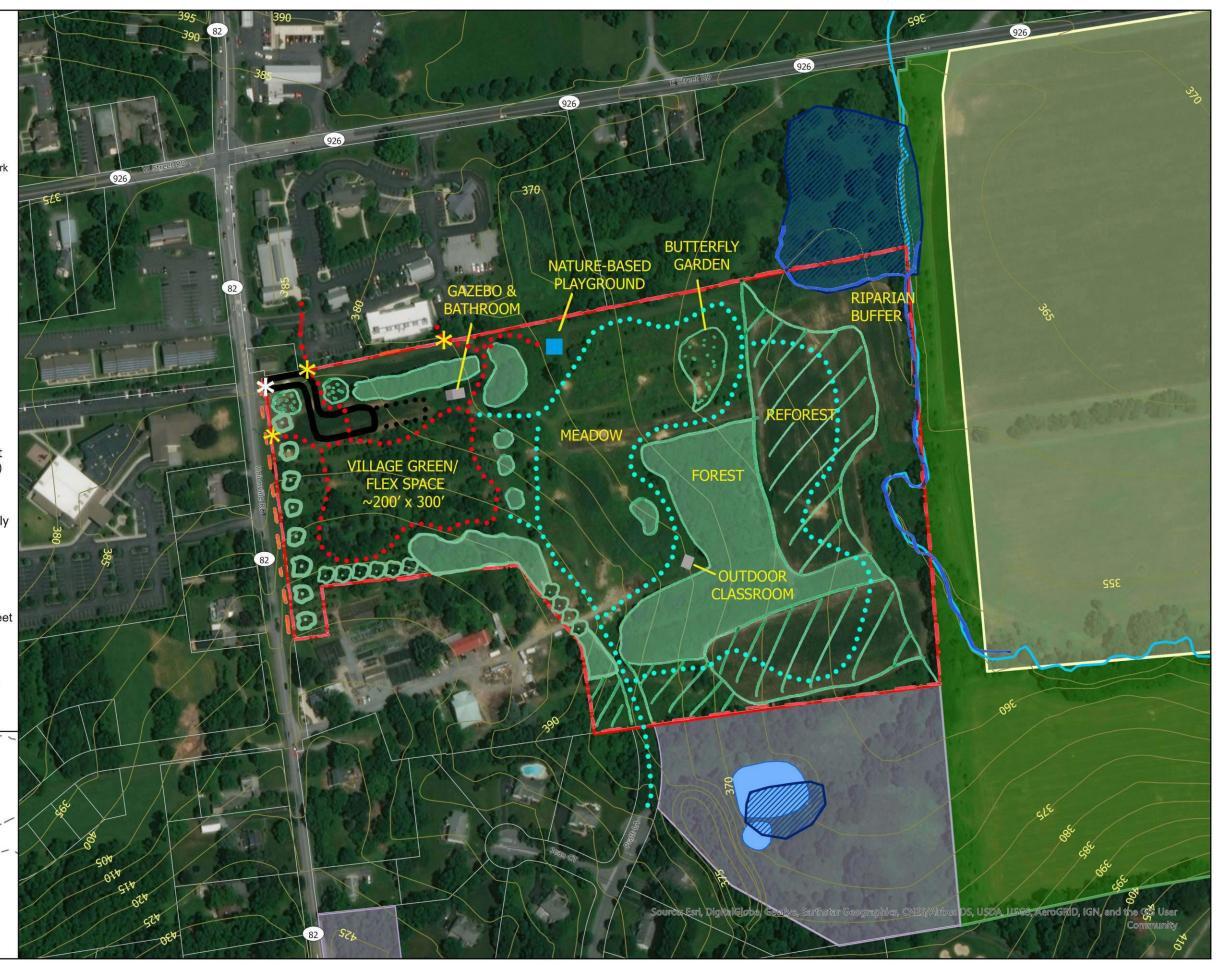


New Park

Draft-Aerial Map-Draft East Marlborough Township, Chester County *Note: Benches, picnic tables, and access points for electricity may be considered for the site in future park master planning efforts. Newly Acquired Parkland ∽ Streams Wetlands Water Bodies ── 5 ft Contours Tax Parcels Protected Lands Agricultural Easements HOA Open Space Conservation Easement • • Natural Surface Trail • • Improved Surface Trail Driveway and New Parking Lot • Parking Expansion (If Needed) Community Connector Trail (Improved Surface) * Gateway: Pedestrians/Bike Only S S Gateway: Car Only Vegetation to be Preserved \sim 200 400 n Feet BRANDYWINE CONSERVANCY SOLUTION Data Source: Base Data from Chester County GIS Department, 01/2020

Protected Lands data from Chester County GIS Department, 07/2019 Map Created: March 3, 2020





Chapter 6 Action Plan

- Funding opportunities
- Summary of recommendations (short, medium, and long term)
- Municipal roles and responsibilities





Next Steps

- Draft document <u>link</u> on Township website
- Public review and comments due by September 16, 2020
- Plan Advisory Committee and consultant review public comments
- Final Plan presented to BOS at October meeting



